Community Master Plan Update Town of Westport, MA



Elaine Ostroff, Co-Chair David Cole, Co-Chair Jack Baughan Ann Boxler Jeff Bull Jim Coyne

Gay Gillespie Jim Hartnett Sean Leach Melissa Pacheco Nancy Rioux What is a Master Plan? Policy/guidance document that:

Stablishes a Vision for the Community

Sets Goals Consistent with the Vision

 Identifies Policies and Actions for Implementation

general





Why do we Master Plan?

The Master Plan is a Town's Framework for: Regulating Permitting Spending Connecting Informing Grants Staffing Studying



Projects from 2004 Plan

- Increase the number of Ball fields and open space facilities – Westport Youth Athletic Association in the process of doing this work
- 2. Economic Development Coordinator Position
- 3. The Town Farm has been protected
- 4. Dredging of the River
- 5. Open Space Preservation and Acquisition
- 6. A number of Zoning Initiatives
 - Site Plan Review
 - Low Impact Development Bylaw
 - Flexible Frontage Bylaw
 - Inclusionary Housing Bylaw



What is the update process?

- Master Plan Update Committee
- Public Input
 - Public Vision Session
 - Monthly Public Meetings
 - Survey
 - Input from Committees and Boards
 - Public Workshops
- Document development
- Local approval
- Implementation

Implementation

- Buy-in from BOS, Departments, Boards and Committees
- Stablish an Implementation Committee
 - Meet Semi Annually
 - Prioritize Action Items

Master Plan Content

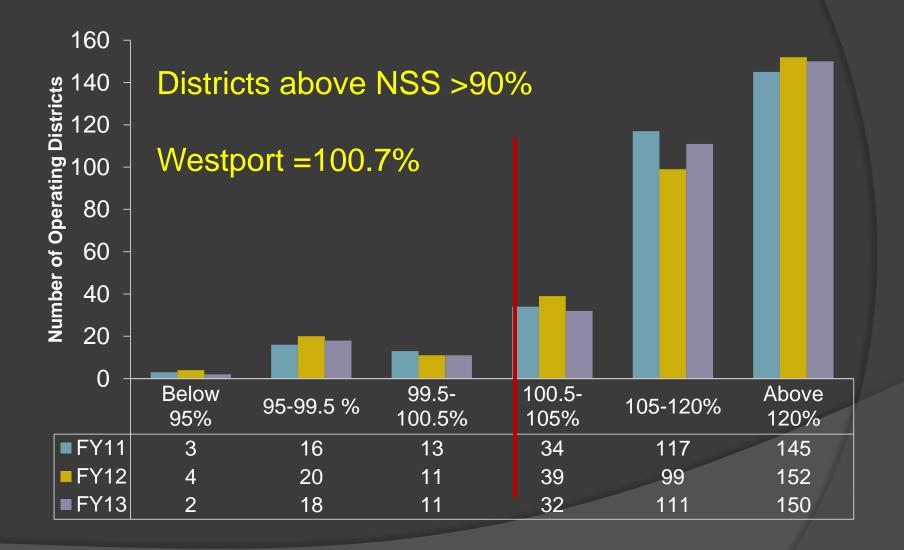
- Land Use
- Open Space & Recreation
- Cultural & Historic Resources
- Water, Wastewater & Stormwater
- Traffic & Circulation
- Economic Development
- Housing
- Capital Facilities & Human Resources

New Chapter

Education



Most Districts Spend in Excess of Their Net School Spending (NSS) Requirement (www.doe.mass.edu/)

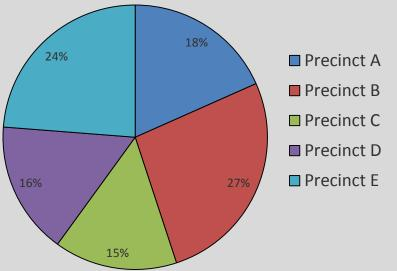


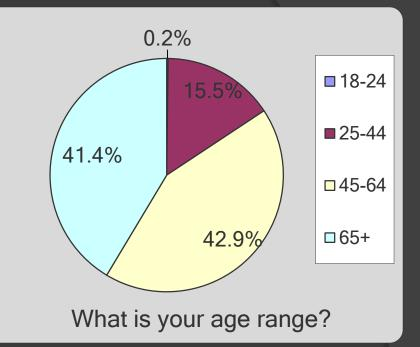
Public Workshops

	Elements	Date
Public Forum #1	 Natural Resources Open Space & Recreation Water, Wastewater, Stormwater 	Sat. 4/12/14
Public Forum #2	 Economic Development Housing Transportation 	Sat. 9/27/14
Public Forum #3	 Capital Facilities & Human Resources Land Use Cultural Resources 	Sat. 10/25/14
Public Forum #4	 Schools/Education 	Sat. 2/7/15

Survey

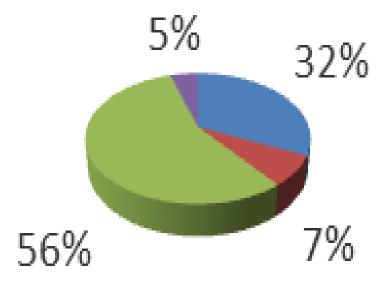
In which precinct do you reside?





How fast is Westport Growing?

Too Fast Too Slow About Right No Opinion



	Oppose, not needed	Favor, but not for higher taxes	Favor even if higher taxes	No Opinion
Improving school facilities and education standards	10.6%	45.3%	41.2%	2.9%
Purchase open space for conservation	18.0%	47.9%	29.1%	5.0%
Maintenance and capital improvements for town buildings	7.3%	61.1%	29.1%	2.6%
Improving recreation activities	16.3%	55.1%	24.0%	4.6%

Open Response - What do you like most about living in Westport?					
	Responses	Percentage			
Rural Community/Country Living	368	30.5%			
Coastline and Beaches	286	23.7%			
Quiet, Peacefulness and	17.6%				
Tranquility	212	17.070			
Open Space and Natural Resources	162	13.4%			
Family Farms and Farmland	122	10.1%			
Low Taxes	101	8.4%			
Quality of Life and Community	97	8.0%			
Public Safety	54	4.5%			
Small Businesses	50	4.1%			
Law Traffic Congestion	35	2.9%			
Schools	27	2.2%			
Elderly Services	8	0.7%			
Artists	4	0.3%			

What do you like least about living in Westport ?				
	Referenced			
Schools	154			
Politics	141			
Taxes	75			
Sidewalks	35			
Cars	69			
Growth	14			
Transportation	10			
Parking	10			

Population 2010 Census

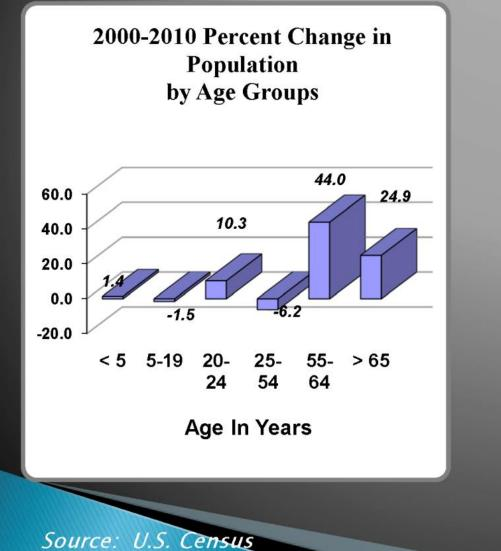
Massachusetts Median Age 2010 39.1
Bristol County Median Age 2010 38.7

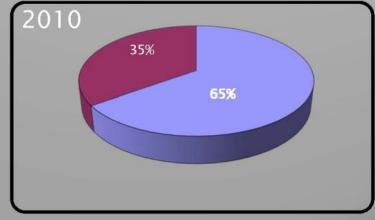
Town of Westport Median Age 45.6

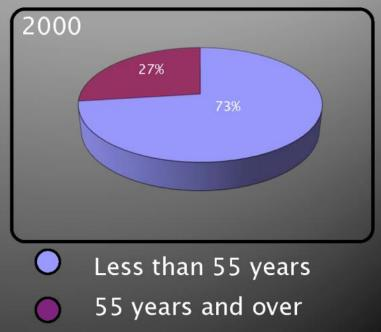
In 2000 Westport Median Age was 41.0

Source US Census

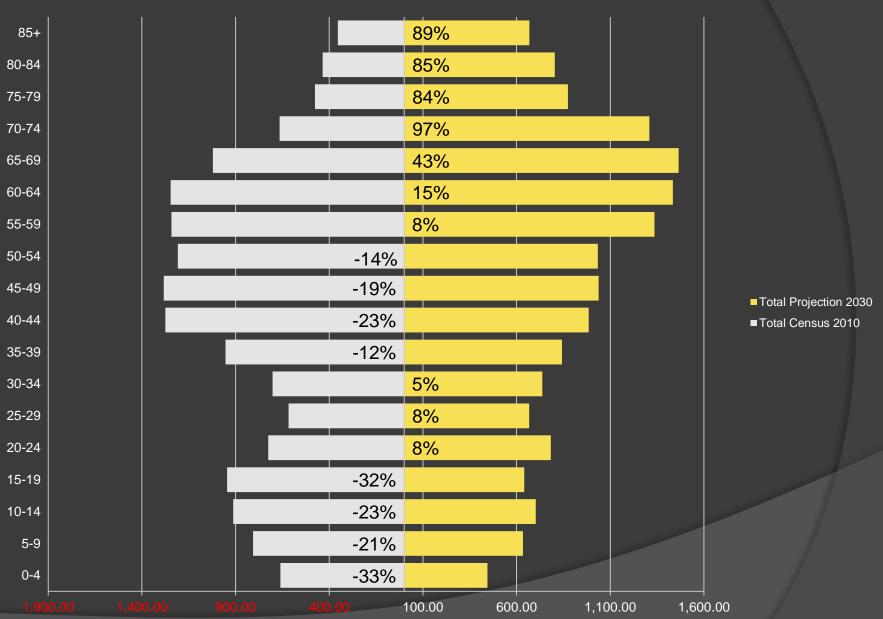
Shifting Population







Total Population 2010-2030



Source: UMass Donahue Institute Population Projections. December 2013.

How do you connect with the process?

• Website:

http://planningboard.westport-ma.com/masterplan

 Contact Planning Department, Planning Board or Master Plan Committee



Land Use

O Preserve Westport's Rural Appearance Oirect Growth to Appropriate Areas **Natural Resources** O Protect Westport's Natural Resources Reduce Nitrogen Levels in the River **Open Space and Recreation** Completion of Athletic Fields Ontinue to Preserve Critical Parcels



Water, Wastewater, Stormwater Treatment of Stormwater Or Provide Clean Drinking Water **Traffic & Circulation** Intersection Improvements Routes 177 & 6 **Economic Development** Improve Public Infrastructure Support Existing Businesses



Housing

 Provide a Range of Housing Choices to Meet Town Needs

Capital Facilities

 Provide a Town Wide Building Assessment

Cultural and Historic Resources

- Increase Awareness of the Arts
- Preserve and Protect Westport's Historical Resources



Education

- Community Outreach, Public Relations
 - Communicate the importance and value of education to the community
- Output Provide State-of-the-art Facilities
- Maximize Use of School Facilities for the Community

